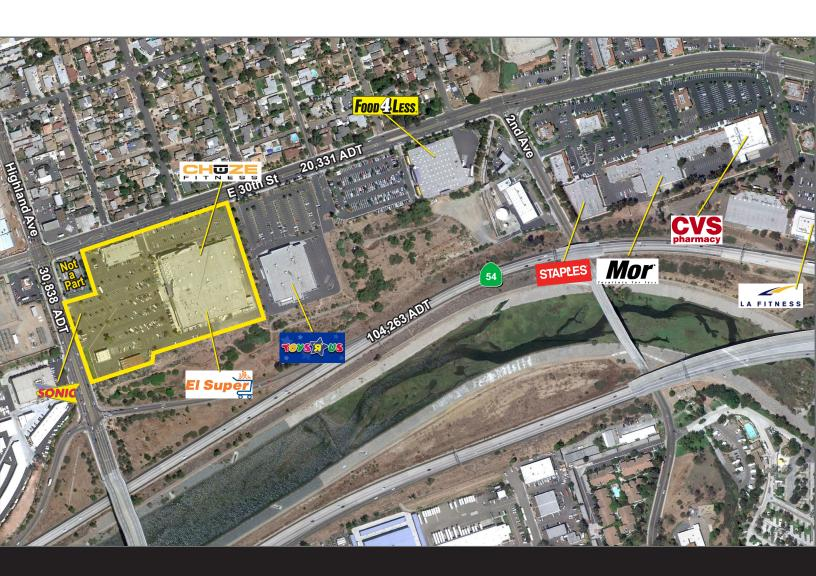
Sweetwater Square

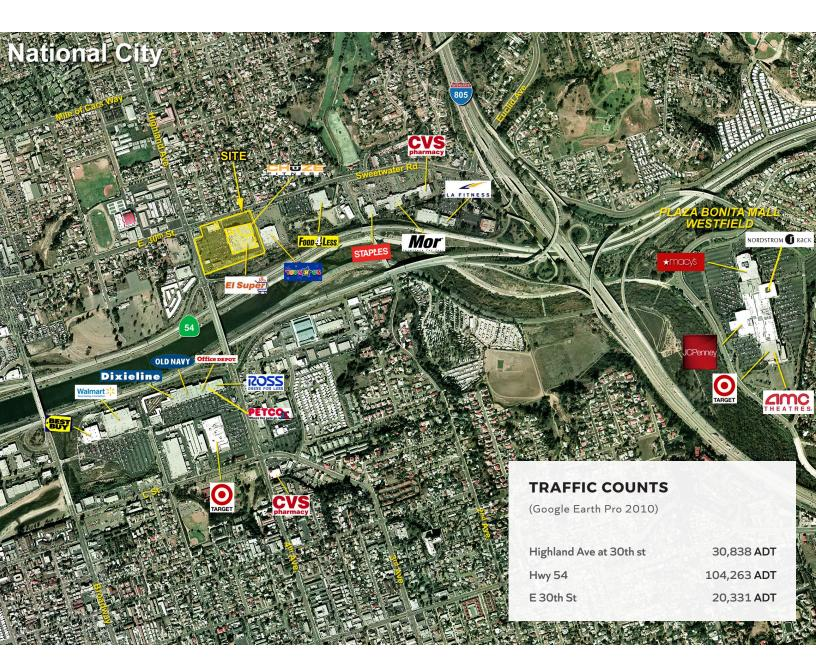
NEC Highland & Hwy 54, National City, CA

NEW 2,000 SF SPACE POTENTIALLY AVAILABLE SOON



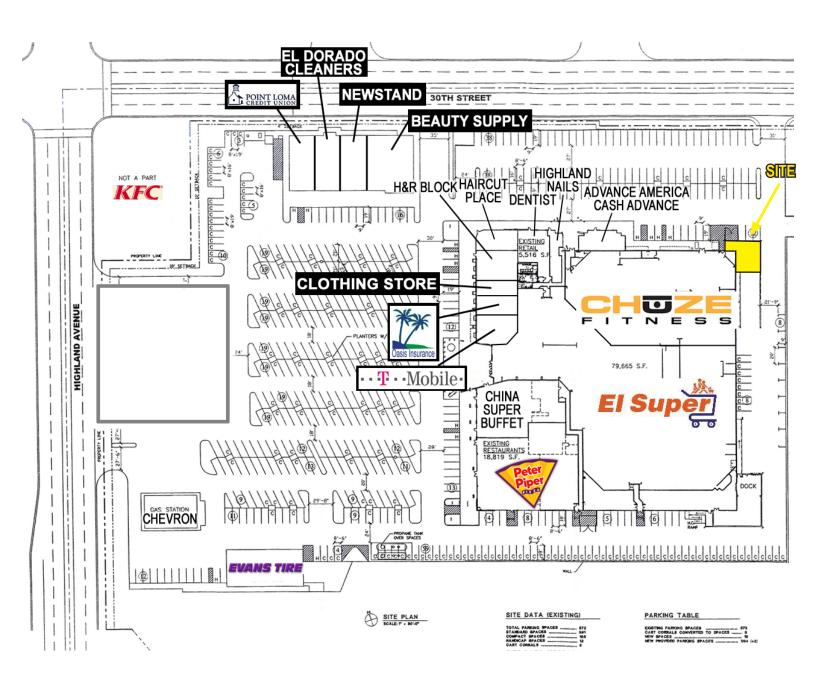
RON PEPPER

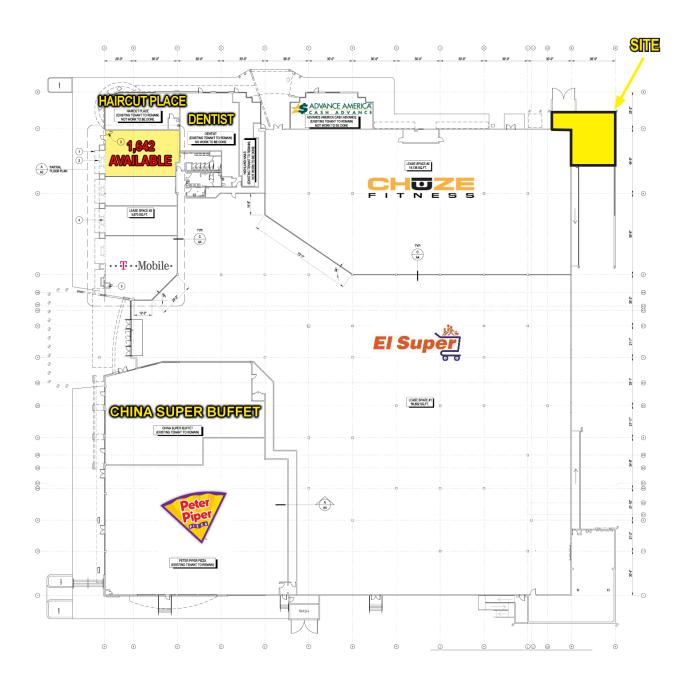
RETAIL INSITE



FEATURES

- Center currently 100% leased. A new potential space approximately 2,000 SF- Available soon!
- One of the best intersections in the trade area
- Hwy 54 is the dominant retail corridor in South San Diego County
- Great freeway visibility
- Over 793,000 people in a 7-mile radius
- Average household income of \$58,831 in 7-mile radius







Highland Ave & State Hwy 54 | National City, CA

ŤŤŤ POPULATION	1 MILE	3 MILES	5 MILES
Estimated Population	29,022	190,229	462,596
Forecasted Population (2021)	31,705	204,622	491,049
hhh households			
Households	8,931	54,894	132,555
(1) AVG HHD INCOME			
Estimated Avg Household Income	\$58,998	\$68,770	\$73,830
Avg Family Income	\$53,872	\$63,368	\$69,264
MEDIAN HH INCOME			
Estimated Median Household Income	\$43,739	\$51,568	\$56,428
Median Family Income	\$44,765	\$52,235	\$57,801
\$\$\$ PER CAPITA INCOME			
Est. Proj. Per Capita Income	\$23,289	\$24,933	\$24,089
\$\$ OTHER INCOME			
Est. Proj. Median Disposable Income	\$37,739	\$43,232	\$46,711
DAYTIME DEMOS			
Total Number of Businesses	 798	4,825	9,555
Total Number of Employees	8,683	77,529	143,242
TTT RACE & ETHNICITY	1 MILE	3 MILES	5 MILES
White	13,301 51.0%	83,253 47.3%	192,592 44.5%
Black or African American	1,262 4.8%	12,904 7.3%	42,289 9.8%
American Indian & Alaskan Native	299 1.1%	1,681 1.0%	3,663 0.8%
Asian	1,884 7.2%	22,489 12.8%	57,417 13.3%
Hawaiian & Pacific Islander	122 0.5%	1,351 0.8%	3,218 0.7%
Other Race	7,810 30.0%	44,688 25.4%	108,721 25.1%
Two or More Races	1,390 5.3%	9,07 5.5%	24,545 5.7%
Î † AGE DISTRIBUTION			
Median Age	33.01 yrs	33.06 yrs	33.40 yrs
HOUSING			
Total Housing Units	8,647	54,324	132,775